

Cambridge International Examinations Cambridge International Advanced Subsidiary and Advanced Level

#### GEOGRAPHY

Paper 3 Advanced Human Options INSERT

9696/33 May/June 2014

1 hour 30 minutes



#### READ THESE INSTRUCTIONS FIRST

This Insert contains all the Figures and Photographs referred to in the questions.

This document consists of 5 printed pages and 3 blank pages.

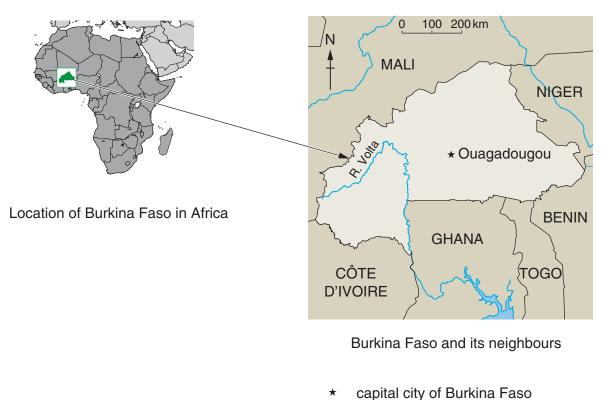


## Fig. 1 for Question 1

## Extract from a report on Burkina Faso in 2012

### 'Drought and Food Shortages threaten the People of Northern Burkina Faso.'

Humanitarian organisations express great concern for the people of Burkina Faso, a country in the Sahel region of West Africa. Most farmers in this country are subsistence farmers and the majority of households in the north are pastoralists. These people regularly face food shortages; usually at the end of the dry season in May or June. This year, shortages are so severe that families are competing with their animals for food from the wild, such as from thorny bushes.





Rivers and lakes

Photographs A and B for Question 4

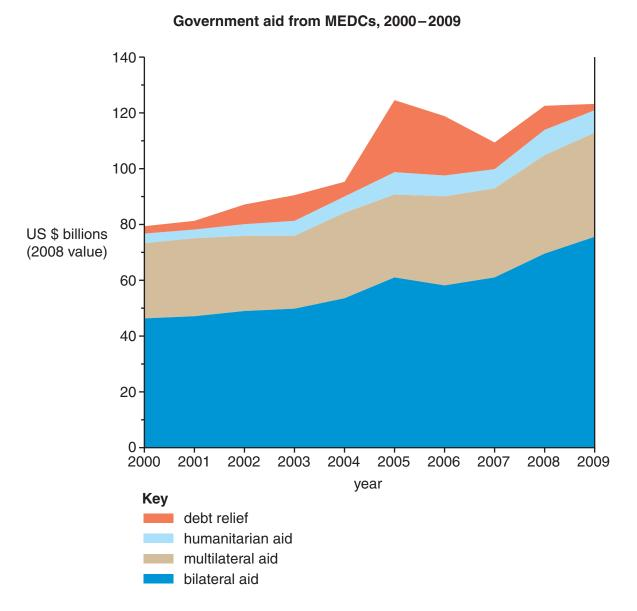
3



Photograph A An area on the edge of a town in South America

Photograph B A rural area in northern Australia





4

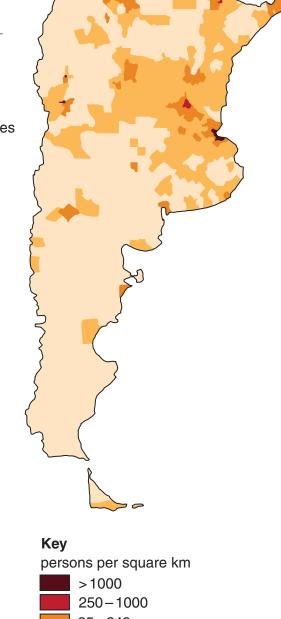
© UCLES 2014

5



Fig. 3B

Human development index in Argentina in 1990 Population density in Argentina 1990 Jujuy Formosa Salta Tuçumán Santiago Misiones Catamarca del 30° S Estero La Corrientes Rioja Santa San Córdoba) Fe Juan Entre San Rios City of Luis **Buenos Aires** Mendoza **Buenos** La Aires Pampa Neuquén Río Negro Chubut Atlantic Ocean Santa Cruz 50° S Tierra del Fuego km ō 200 Key Key personal wellbeing very high HDI 0.900 or over >1000 high HDI 0.800 - 0.899medium HDI 0.700 - 0.79925 - 2495 - 24Santa Cruz province name <4 30° line of latitude



# **BLANK PAGE**

# **BLANK PAGE**

#### **BLANK PAGE**

#### Copyright Acknowledgements:

 Question 1 Fig. 1
 Image: The World Factbook; Central Intelligence Agency; https://www.cia.gov/library/publications/the-world-factbook/geos/uv.html; August 2012.

 Question 4 Photograph A
 Image: www.ecocitylab.org/laboquilla.html

 Question 4 Photograph B
 Image: www.ecocitylab.org/laboquilla.html

 Question 5 Fig. 2
 Image: www.eulk-solids-handling.com/management/projects\_contract/articles/347007.

 Question 8 Figs 3A & 3B
 Socioeconomic Data & Applications Center; http://sedac.ciesin.columbia.edu/gpw/country.jsp?iso=ARG.

Permission to reproduce items where third-party owned material protected by copyright is included has been sought and cleared where possible. Every reasonable effort has been made by the publisher (UCLES) to trace copyright holders, but if any items requiring clearance have unwittingly been included, the publisher will be pleased to make amends at the earliest possible opportunity.

Cambridge International Examinations is part of the Cambridge Assessment Group. Cambridge Assessment is the brand name of University of Cambridge Local Examinations Syndicate (UCLES), which is itself a department of the University of Cambridge.

© UCLES 2014

9696/33/INSERT/M/J/14